

Block :A (MALLIKARJUNA)

Floor Name	Total Built Up Area (Sq.mt.)	Deductions (Area in Sq.mt.)		Proposed FAR Area (Sq.mt.)	Total FAR Area (Sq.mt.)	Tnmt (No.)	
		StairCase	StairCase Void Parking		Resi.		
Terrace Floor	14.58	14.58	0.00	0.00	0.00	0.00	00
Second Floor	38.69	0.00	0.00	0.00	38.69	38.69	00
First Floor	58.45	0.00	11.52	0.00	46.93	46.93	00
Ground Floor	58.45	0.00	0.00	0.00	58.45	58.45	01
Stilt Floor	56.95	0.00	0.00	47.63	0.00	9.32	00
Total:	227.12	14.58	11.52	47.63	144.07	153.39	01
Total Number of Same Blocks :	1						
Total:	227.12	14.58	11.52	47.63	144.07	153.39	01

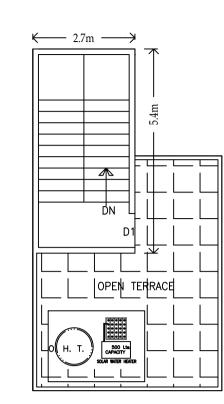
UnitBUA Table for Block :A (MALLIKARJUNA)

FLOOR	Name	UnitBUA Type	UnitBUA Area	Carpet Area	No. of Rooms	No. of Tenement
GROUND FLOOR PLAN	SPLIT 1	FLAT	89.22	89.22	4	1
FIRST FLOOR PLAN	SPLIT 1	FLAT	0.00	0.00	3	0
SECOND FLOOR PLAN	SPLIT 1	FLAT	0.00	0.00	3	0
Total:	-	-	89.22	89.22	10	1


Required Parking(Table 7a)

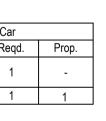
	Block	Туре	SubUse	Area	Units		Са		
	Name	турс	Subose	(Sq.mt.)	Reqd.	Prop.	Reqd./Unit	Re	
	A (1)	Residential	Plotted Resi development	50 - 225	1	-	1	1	
		Total :		-	-	-	-	,	
I	Parking Check (Table 7b)								

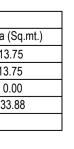
Vehicle Type	Re	eqd.	Achieved		
venicie i ype	No.	Area (Sq.mt.)	No.	Area (
Car	1	13.75	1	13.	
Total Car	1	13.75	1	13.	
TwoWheeler	-	13.75	0	0.	
Other Parking	-	-	-	33	
Total		27.50	47.63		



TERRACE FLOOR PLAN







Approval Condition :

This Plan Sanction is issued subject to the following conditions :

1. Sanction is accorded for the Residential Building at 25/5, SIRSI ROAD, CHAMARAJPET , Bangalore.

a).Consist of 1Stilt + 1Ground + 2 only. 2. Sanction is accorded for Residential use only. The use of the building shall not be deviated to any

other use. 3.47.63 area reserved for car parking shall not be converted for any other purpose. 4.Development charges towards increasing the capacity of water supply, sanitary and power main

has to be paid to BWSSB and BESCOM if any.

5. Necessary ducts for running telephone cables, cubicles at ground level for postal services & space for dumping garbage within the premises shall be provided. 6. The applicant shall INSURE all workmen involved in the construction work against any accident / untoward incidents arising during the time of construction.

7. The applicant shall not stock any building materials / debris on footpath or on roads or on drains. The debris shall be removed and transported to near by dumping yard.

8. The applicant shall maintain during construction such barricading as considered necessary to prevent dust, debris & other materials endangering the safety of people / structures etc. in & around the site.

9. The applicant shall plant at least two trees in the premises. 10.Permission shall be obtained from forest department for cutting trees before the commencement

of the work. 11.License and approved plans shall be posted in a conspicuous place of the licensed premises. The building license and the copies of sanctioned plans with specifications shall be mounted on

a frame and displayed and they shall be made available during inspections. 12.If any owner / builder contravenes the provisions of Building Bye-laws and rules in force, the Architect / Engineer / Supervisor will be informed by the Authority in the first instance, warned in the second instance and cancel the registration if the same is repeated for the third time. 13. Technical personnel, applicant or owner as the case may be shall strictly adhere to the duties and responsibilities specified in Schedule - IV (Bye-law No. 3.6) under sub section IV-8 (e) to (k). 14. The building shall be constructed under the supervision of a registered structural engineer. 15.On completion of foundation or footings before erection of walls on the foundation and in the case

of columnar structure before erecting the columns "COMMENCEMENT CERTIFICATE" shall be obtained. 16.Drinking water supplied by BWSSB should not be used for the construction activity of the building. 17. The applicant shall ensure that the Rain Water Harvesting Structures are provided & maintained in good repair for storage of water for non potable purposes or recharge of ground water at all times having a minimum total capacity mentioned in the Bye-law 32(a). 18. If any owner / builder contravenes the provisions of Building Bye-laws and rules in force, the

authority will inform the same to the concerned registered Architect / Engineers / Supervisor in the first instance, warn in the second instance and cancel the registration of the professional if the same is repeated for the third time.

19. The Builder / Contractor / Professional responsible for supervision of work shall not shall not materially and structurally deviate the construction from the sanctioned plan, without previous approval of the authority. They shall explain to the owner s about the risk involved in contravention of the provisions of the Act, Rules, Bye-laws, Zoning Regulations, Standing Orders and Policy Orders of the BBMP. 20.In case of any false information, misrepresentation of facts, or pending court cases, the plan

sanction is deemed cancelled.

Special Condition as per Labour Department of Government of Karnataka vide ADDENDUM (HosadaagiHoodike) Letter No. LD/95/LET/2013, dated: 01-04-2013 :

1.Registration of

Applicant / Builder / Owner / Contractor and the construction workers working in the construction site with the "Karnataka Building and Other Construction workers Welfare Board"should be strictly adhered to

2. The Applicant / Builder / Owner / Contractor should submit the Registration of establishment and list of construction workers engaged at the time of issue of Commencement Certificate. A copy of the same shall also be submitted to the concerned local Engineer in order to inspect the establishment and ensure the registration of establishment and workers working at construction site or work place. 3. The Applicant / Builder / Owner / Contractor shall also inform the changes if any of the list of workers engaged by him.

4.At any point of time No Applicant / Builder / Owner / Contractor shall engage a construction worker in his site or work place who is not registered with the "Karnataka Building and Other Construction workers Welfare Board".

Note :

1.Accommodation shall be provided for setting up of schools for imparting education to the children o f construction workers in the labour camps / construction sites. 2.List of children of workers shall be furnished by the builder / contractor to the Labour Department

which is mandatory 3.Employment of child labour in the construction activities strictly prohibited.

4.Obtaining NOC from the Labour Department before commencing the construction work is a must. 5.BBMP will not be responsible for any dispute that may arise in respect of property in question. 6.In case if the documents submitted in respect of property in question is found to be false or fabricated, the plan sanctioned stands cancelled automatically and legal action will be initiated.

The plans are approved in accordance with the acceptance for approval the Assistant Director of town planning (WEST) on date:01/06/2020 vide lp number: BBMP/Ad.Com./WST/1374/19-20 subje to terms and conditions laid down along with this building plan approval.

Validity of this approval is two years from the date of issue.

Name : VEERESH ALADAKATTI Designation : Assistant Director Town Planning (ADTP) Organization : BRUHAT BANGALORE MAHANAGARA PALIKE.. Aluming Date : 16-Jun-2020 17: 44:13

ASSISTANT DIRECTOR OF TOWN PLANNING (WEST

BHRUHAT BENGALURU MAHANAGARA PALIKE

Block USE/SUBUSE Details

Block Name	Block Use	Block SubUse	Block Structure	Block Land Use Category		
A (MALLIKARJUNA)	Residential	Plotted Resi development	Bldg upto 11.5 mt. Ht.	R		
FAR &Tenement Details						

Block	No. of Same Bldg	Total Built Up Area (Sq.mt.)		ons (Area in	. ,	Proposed FAR Area (Sq.mt.)	Total FAR Area (Sq.mt.)	Tnmt (No.)
			StairCase	Void	Parking	Resi.	· · · /	
a (Mallikarjuna)	1	227.12	14.58	11.52	47.63	144.07	153.39	01
Grand Total:	1	227.12	14.58	11.52	47.63	144.07	153.39	1.00

						SCALE :	1:100
		PLOT BOUNDARY					
		ABUTTING ROAD PROPOSED WORK (C	,				
		EXISTING (To be retai	nolished)				
AREA STA	TEMENT (BBMP)		N NO.: 1.0.11 N DATE: 01/11/201	3			
Authority: I	BBMP		: Residential	walanmant			
Application	Com./WST/1374/19-20 Type: Suvarna Parvangi	Land Use	Use: Plotted Resi de e Zone: Residential	-			
Nature of S Location: F	ne Specified as per Z.R: NA	PID No. (Locality /	Plot No.: 25/5 (As per Khata Extra / Street of the proper	,	HAMARAJPET		
Ward: War	-						
AREA DE		(A)				SQ.MT. 87.78	
	A OF PLOT GE CHECK	(A-Deduc	ctions)			87.78	
	Permissible Coverage a Proposed Coverage Are Achieved Net coverage	ea (64.88 %)				57.06 56.95	
FAR CHE	Balance coverage area					56.95 0.11	
	Permissible F.A.R. as p Additional F.A.R within					197.51 0.00	
	Allowable TDR Area (60 Premium FAR for Plot v	0% of Perm.FAR)				0.00	
	Total Perm. FAR area (Residential FAR (93.93	2.25)				197.51 144.08	
	Proposed FAR Area Achieved Net FAR Area	()				153.39 153.39	
BUILT U	Balance FAR Area (0.5 PAREA CHECK Proposed BuiltUp Area Achieved BuiltUp Area	50)				44.12 227.12 227.12	
Approval	Date : 06/01/2020 1::	32:36 PM					
Payment I	Details						
Sr No.	Challan Number	Receipt Number	Amount (INR)	Payment Mode	Transaction Number	Payment Date	Remark
1	BBMP/42279/CH/19-20	BBMP/42279/CH/19-		Online	9882140501	02/19/2020 1:20:01 PM	-
	No. 1		Head Scrutiny Fee		Amount (INR) 1616.21	Remark -	
val by ¹²⁰ ubject /al.	OWNER / C SIGNATURE OWNER'S A NUMBER & P. MALLIKAF ROAD, BANG AADHAAR N	DDRESS WI CONTACT RJUNA # F-39 GALORE	TH ID NUMBER : 9, 6TH CRC		Lolli	froz ~	
	- ARCHITECT,	/ENGINEER					
	/SUPERVISO B.V SRIDHAF CROSS, CHA ROAD, 8TH O BCC/BL-3.6E PROJECT TIT PLAN SHOW	OR 'S SIGN R NO.117/1, 3 AMRAJPET./I CROSS, CHA 5-3871/2013-1 TLE :	3RD MAIN nNO.117/1, AMRAJPET 14	3R	M		TE
	DRAWING	SI ROAD, CH P.I.D NO-46-2	HAMRAJPE 2-25/5.		ORE, WA		· L
	SHEET NO			30\$_\$MALL		A	

	-	
Sr No.	Challan	Receipt
SENO.	Number	Number
1	BBMP/42279/CH/19-20	BBMP/42279/CH/19
	No.	
	1	

			SCALE : 1:100			
COLOR PLOT BOL	UNDARY					
	G ROAD ED WORK (COVERAGE AREA) G (To be retained)					
EXISTING	(To be demolished) VERSION NO.: 1.0.11					
DETAIL:	VERSION DATE: 01/11/2018					
BBMP :	Plot Use: Residential Plot SubUse: Plotted Resi development					
Com./WST/1374/19-20 Type: Suvarna Parvangi ype: Building Permission	Land Use Zone: Residential (Mixed) Plot/Sub Plot No.: 25/5					
Sanction: New Ring-I ne Specified as per Z.R: NA	PID No. (As per Khata Extract): 46-2-25/5 Locality / Street of the property: SIRSI ROA	D, CHAMARAJPET				
st :d-140 /istrict: 107-Charmarajpet						
TAILS: F PLOT (Minimum)	(A)	SQ.1 8	MT. 7.78			
AGE CHECK	(A-Deductions)		7.78			
Permissible Coverage area (65.00 Proposed Coverage Area (64.88 % Achieved Net coverage area (64.	%)	5	7.06 6.95			
Balance coverage area left (0.13)	,		6.95 0.11			
Permissible F.A.R. as per zoning r Additional F.A.R within Ring I and			17.51 0.00			
Allowable TDR Area (60% of Pern Premium FAR for Plot within Impa	n.FAR)		0.00 0.00			
Total Perm. FAR area (2.25) Residential FAR (93.93%)		19	17.51 4.08			
Proposed FAR Area Achieved Net FAR Area (1.75)		15	3.39 3.39			
Balance FAR Area (0.50) P AREA CHECK Proposed BuiltUp Area			4.12			
Achieved BuiltUp Area			7.12 7.12			
Date : 06/01/2020 1:32:36 PM	M					
Details						
	Receipt Amount (INR) Payment M	ode Transaction Paym	nent Date Remark			
	Number Number Number Number 2279/CH/19-20 1616.21 Online	9882140501 1:20	19/2020 D:01 PM			
No. 1	Head Scrutiny Fee	Amount (INR) Re 1616.21	emark -			
OWNER / GPA H SIGNATURE OWNER'S ADDRE NUMBER & CON P. MALLIKARJUNA ROAD, BANGALOF AADHAAR NO-675	SS WITH ID Tact Number : A # F-39, 6th Cross, sir Re 5 185775507	SI	No.			
- ARCHITECT/ENGI /SUPERVISOR 'S						
B.V SRIDHAR NO.117/1, 3RD MAIN ROAD, 8TH CROSS, CHAMRAJPET./nNO.117/1, 3R ROAD, 8TH CROSS, CHAMRAJPET. BCC/BL-3.6E-3871/2013-14						
	HE PROPOSED RESIDEN AD, CHAMRAJPET, BANG NO-46-2-25/5.		AT SITE			
DRAWING TITLE	E : 2002268475-29 12-02-30\$_\$MA					
SHEET NO :	1					

This is a system generated drawing as per the soft copy submitted by the Architect/ License Engineer